Jour. Indian Association of Sedimentologists, Vol. 34, Nos. 1 & 2. (2017), pp. 93-101

Change in Depositional Environment of Maharashtra Coast, Central West Coast of India

VOLVOIKAR S. P.¹ AND NAYAK G. N.² 1. National Institute of Oceanography, Dona Paula, Goa 2. Goa University, Taleigao Plateau, Goa Email: samida2010@gmail.com; gnnayak@unigoa.ac.in

Abstract: Deposition of organic matter in nearshore and offshore regions largely depends upon the contribution from terrestrial inputs. Rivers are the major pathways of organic matter to these regions. Any change in fluvial or estuarine inputs therefore will significantly affect the biogeochemical processes operating in nearshore and offshore environments. Significant change in distribution patterns of grain size, organic carbon, TOC/TN ratio, diatom assemblages and carbon isotope ratio values have been noted in the cores collected from Khonda creek, Dudh creek, Vaitarna estuary, Amba estuary, Kundalika estuary, Rajapuri creek and Savitri estuary. All these estuaries and creeks located along central west coast of India indicated a transition from river dominated depositional environment in the past to marine dominated depositional environment in recent years. Since these estuaries and creeks are the pathways of terrestrial material load to eastern Arabian Sea region, decrease in input of terrestrial material load over time has significantly affected the biogeochemical processes operating in this region.

Keywords: Creeks, Deposition, Estuaries, Organic matter, Sediments

INTRODUCTION

Coastal regions are the important sites of biogeochemical transformations including biological production, sediment retention and nutrient transformation (Bianchi, 2007). An estimate of over 80% of global burial of organic carbon occurs in margins adjacent to the rivers (Berner, 1982; Hedges, 1992; Hedges and Keil, 1995). Deposition of organic matter largely depends upon contributions from marine and terrestrial sources in coastal regions. Recent studies have highlighted coastal and nearshore areas as important sites where both terrigenous and marine derived organic matter is actively recycled (Aller, 1998; Aller et al., 2004; Blair et al., 2003, 2004; Gordon and Goni, 2003; Stein and Macdonald, 2004). The elevated sediment accumulation rates and the input of recalcitrant organic matter from terrigenous sources both contribute to the efficient sequestration of carbon in the coastal regions (Goni et al., 2005). Information about processes controlling the delivery of organic matter to coastal sediments and mechanisms that underlie their preservation is therefore important to our understanding of global biogeochemical cycles (Canuel et al., 1997).

Rivers draining into the sea are the major pathways of terrestrial input (organic and clastic matter) to coastal and near shore regions. Any change in riverine freshwater input and associated material load therefore directly influence the coastal and offshore regions. Intertidal mudflat and mangrove sediments within estuaries and creeks are known to act as repositories, which store signatures of such changes effectively in different geochemical phases. Study of variation in marine and terrestrial organic matter sources within these sediments provide important information on changes in riverine inputs from past to present. And this information can be used to understand its possible influence on biogeochemical processes operating in the off shore regions. However, impact of such changes will be significant on global level, only if they occur on a larger geographical area for similar time frame and this needs to be assessed.

Rivers supplying freshwater and terrestrial organic and inorganic particulate and dissolved material to Arabian Sea are rapid, short and swift flowing and having hardly any delta formations as compared to those rivers in the east. It is suggested that, in addition to large rivers, smaller rivers also significantly contribute to the overall global carbon budget. Thus, studies should be carried out on smaller rivers to better understand the influence of environmental changes on coastal regions. However, earlier studies carried out along west coast of India emphasized on metal pollution (Fernandes and Nayak, 2012a, b; Siraswar and Nayak, 2011 Fernandes et al., 2011; Kumar and Edward, 2009; Nair and Ramchandran, 2002; Nair and Sujatha, 2012; Harikumar et al., 2009; Ram et al., 2003). Significant work has also been carried out to understand sources and factors controlling metal distribution (Singh and Nayak, 2009; Pande and Navak, 2013a, b; Volvoikar and Navak, 2013a,

b; Singh et al., 2013), distribution and association of metals within clay fraction (Volvoikar and Nayak, 2014) and bioavailability of metals (Volvoikar and Nayak, 2015; Dessai and Nayak, 2009). Limited studies that were carried out on margins and near shore areas of west coast of India also focused mainly on pollution aspect (Karbassi and Shankar, 2005).

Maharashtra state located along the west coast of India harbors a number of westward flowing rivers. It is the state with highest number of dams in India. Coastal Maharashtra is also one of the most rapidly industrializing and urbanizing regions of India. Thus, mudflat and mangrove sediment cores of Vaitarna estuary (Volvoikar et al., 2014), Kundalika estuary (Pande and Nayak, 2013), Rajapuri Creek (Pande, 2014), Savitri estuary (Pande, 2014), Vashishti estuary (Pande, 2014), Amba estuary (Pande et al., 2014), Dudh creek (Volvoikar and Nayak, 2013a) and Khonda creek located along the coast of Maharashtra state have been studied (Table 1) individually to understand changes in depositional environment from past to present (Fig. 1). In this paper an attempt is made to understand the processes operating all along the coast of Maharashtra state and its significance based on the results of our earlier studies.

STUDYAREA

The coast of Maharashtra is characterized by pocket beaches flanked by rocky cliffs, estuaries, bays and mangroves at some places; while mudflats are found mainly along estuaries and creeks (Nayak, 2005). The coast is affected by medium to high tidal range. In addition to spring and neap tides, semi diurnal tides, seem to have more impact on the tidal estuaries and creeks (Karlekar, 1993). The narrow strip of land between the Arabian Sea and the Sahyadri hills of Maharashtra state is known as Konkan coast. The rocky Konkan coast of Maharashtra is characterized by impressive sea cliffs, sea caves and shore platform at number of places (Mate, 1993). The dominant geomorphic process in the region is terrestrial erosion resulting from high relief (Deswandikar, 1993). Common mangrove species reported from this region are Avicennia alba, Avicennia marina and Sonneratia apetala. Avicennia officinalis, Rhizophora mucronata and Rhizophora apiculata (Naskar and Mandal, 1999). The region is the part of the Deccan volcanic province (DVP) or Deccan Trap. The basaltic terrain has an undulating topography with landforms typical of the DVP (Shankar and Mohan, 2006). The Deccan Trap basalts have uniform tholeiitic composition, are dark green to black volcanic rocks with a wide variety of textural character (Wensink, 1973). In the Northwestern part these tholeiitic basalts show notable picritic and alkali occurrences. They are largely microporphyritic with phenocrysts of plagioclase, subordinate augite and rare olivine (Sano et al., 2001, Sen, 2001). The sediments within the estuary and creeks along this coast will be influenced by the mineral and chemical composition of rocks within the catchment area.

Estuary/ Creek	Name of the Place	Station Location	Core Length (cm)
Khonda Creek	Aagwan	19°57'33.1"N; 72°46'07.1"E	42
Dudh Creek	Murbe	19°44'43.9"N; 72°42'39.6"E	56
Vaitarna Estuary	Chikaldongri	19°28'56.3"N; 72°46'58.7"E	102
Amba Estuary	Dharamtar	18°41'47.60"N; 73°12'41.05"E	50
Kundalika Estuary	Revdanda	18°32`20.76"N; 72°56`11.41"E	66
Rajapuri Creek	Nandale	18°32'55.39"N; 73°00'30.59"E	98
Savitri Estuary	Bankot	17°59'4.54"N; 73°3'53.18"E	100

Table 1. Details of sampling locations of sediment cores.

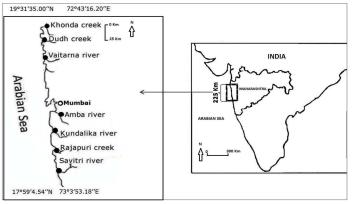


Fig. 1. Study area map of Maharashtra coast.

MATERIALSAND METHODS

Sediment cores were collected using hand operated PVC corer. Following the collection, sub sampling was done at 2 cm interval with the help of a plastic knife in case of all the cores uniformly. The sub-samples were immediately sealed in clean plastic bags, labeled and stored in ice box and transferred to the laboratory. Sampling stations were located using hand held Global Positioning System (GPS). Sediments were oven dried at 60°C in the laboratory. Portion of the dried sample was powdered and homogenized using an agate mortar and pestle. Un-ground sediment samples were used for the analysis of sediment components (sand: silt: clay) and study of diatoms. While, powdered and homogenized samples were used for the estimation of total organic carbon, bulk sediment chemistry, TOC/TN and bulk sedimentary stable carbon (ä¹³C_{org}). In-order to determine the sand: silt: clay ratio, pipette analysis was carried out following Folk (1968). The organic carbon in sediment sub-samples was estimated using the method given by Gaudette et al. (1974) also known as Walkey-Black method. The method utilizes exothermic heating and oxidation with potassium dichromate (K₂Cr₂O₇) and concentrated sulphuric acid (H₂SO₄). Total decomposition of sediments for metal analyses was carried out, wherein 0.3 g of finely powdered sediment sample was digested in open Teflon beaker. 10 ml of 7:3:1 acid mixture of HF, HNO3 and HClO4 was added slowly to the sample. Care was taken to avoid excessive frothing. The mixture was kept overnight and later dried

completely on a hot plate at 70° C. After drying, again 5 ml of the above mixture was added to the beaker and dried for 1 h in order to ensure complete digestion of the sediment. To this 2 ml of concentrated HCl was added and dried completely. To the dried sample 10 ml of 1:1 HNO, was added and warmed for few minutes. The solution was then made to 100 ml using Milli Q water and was then stored in pre-cleaned plastic bottle. The solution was then aspirated into flame atomic absorption spectrophotometer (AAS) (Varian AA240FS) for the analyses of the metals viz. iron (Fe), manganese (Mn), aluminium (Al), copper (Cu), zinc (Zn), cobalt (Co), nickel (Ni) and lead (Pb). Care was taken to avoid contamination at every step. While, for $\ddot{a}^{13}C_{org}$ analysis, acid treated, powdered, oven dried sediment sub-samples were run on a Thermo-Finnigan Delta-V-Plus continuous flow isotope ratio mass spectrometer attached to an elemental analyzer (Thermo EA1112). Whereas, the homogenized and not powdered sediment samples were used for diatom isolation using the method described by Battarbee (1986).

RESULTS AND DISCUSSION

Significant change in distribution patterns of grain size, organic carbon, TOC/TN ratio, diatoms and isotopes were observed in the cores collected from Khonda creek (Fig. 2), Dudh creek (Fig.3) (Volvoikar and Nayak, 2013), Vaitarna estuary (Fig. 4) (Volvoikar et al., 2014), Amba estuary (Fig. 5) (Pande and Nayak 2013a), Kundalika estuary (Fig. 6) (Pande and Nayak, 2013b),

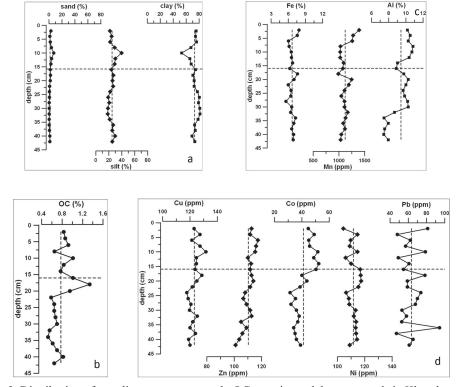


Fig. 2. Distribution of a. sediment components b. OC c. major and d. trace metals in Khonda creek.

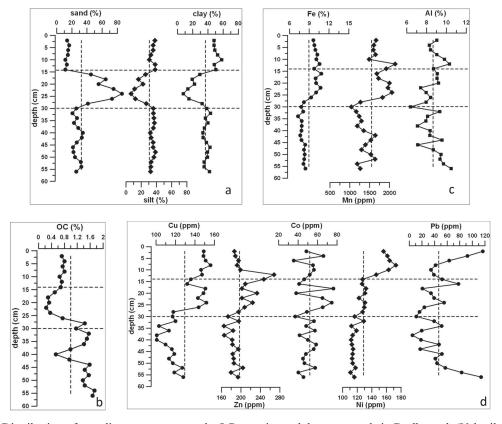


Fig. 3. Distribution of a. sediment components b. OC c. major and d. trace metals in Dudh creek (Volvoikar and Nayak, 2013).

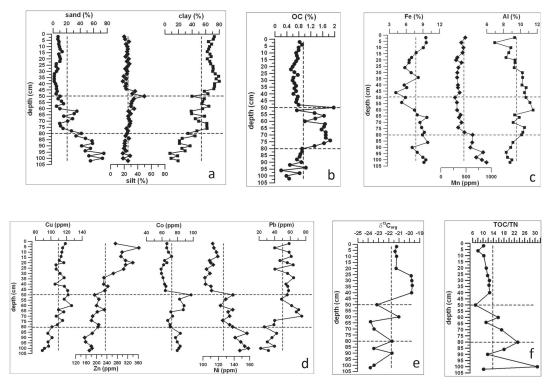


Fig. 4. Distribution of a. sediment components b. OC c. major and d. trace metals e. ä13C_{org} and f. TOC/TN in core collected from Vaitarna estuary (Volvoikar et al., 2014).




Fig. 5. a. Distribution of sediment components and metals b. diatoms in core collected from Amba estuary (Pande and Nayak, 2013a).

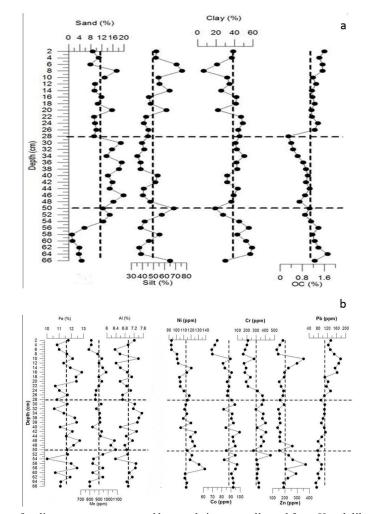


Fig. 6. a. Distribution of sediment components and b. metals in core collected from Kundalika estuary (Pande and Nayak, 2013b).




Fig. 7. a. Distribution of sediment components, OC, TOC/TN b. metals c. diatoms in core collected from Rajapuri creek (Pande et al. 2014a).

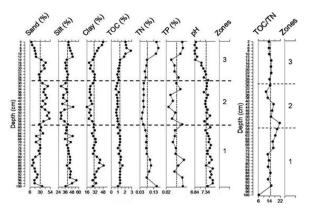


Fig. 8. a. Distribution of sediment components, OC, TOC/TN in core collected from Savitri estuary (Pande 2014).

99

Rajapuri creek (Fig. 7) (Pande et al 2014) and Savitri estuary (Fig. 8) (Pande 2014) present along the central west coast of India. Relatively higher deposition of fine sediments towards the bottom of the cores collected from Dudh creek (Volvoikar and Nayak 2013), Rajapuri creek (Pande et al 2014) and Savitri estuary (Pande 2014) pointed towards deposition under calm conditions in the past. Further, increased sand percentage noted in the middle section of the cores collected from Dudh creek (Volvoikar and Navak 2013), Rajapuri creek (Pande et al 2014), Savitri estuary (Pande 2014) and Kundalika estuary (Pande and Nayak 2013b) suggested a change from calm to higher hydrodynamic conditions. In the top section of the cores higher percentage of fine sediment has been reported from Dudh creek (Volvoikar and Nayak 2013), Rajapuri creek (Pande et al 2014), Savitri estuary (Pande 2014), Vaitarna estuary (Volvoikar et al 2014) and Amba estuary (Pande and Nayak 2013a) suggesting a further change to calmer conditions in recent years. The type of organic matter deposited in estuaries along central west coast of India also showed a corresponding change. Wherein, the relatively higher TOC/TN ratio in the bottom sections of the cores collected from Rajapuri creek (Pande et al 2014), Savitri estuary (Pande 2014) and Vaitarna estuary (Volvoikar et al. 2014) indicated periods when sediment received relatively higher proportion of terrestrial organic matter in the past. Whereas, overall decrease in TOC/TN ratio in the top sections, suggested decrease in terrestrial input in the recent years. These results were also supported by diatom records in Amba estuary (Pande 2014), Rajapuri creek (Pande et al 2014) and Savitri estuary (Pande 2014) and stable carbon isotopic composition in Vaitarna estuary (Volvoikar et al 2014). Thus indicating a transition from river dominated to marine dominated depositional environment over the years within these estuaries. Metal concentration also showed increase towards surface of most of the cores, further providing supporting evidence for increased

marine inundation in recent years (Volvoikar and Nayak 2014) all along the Maharashtra coast.

Since, all the estuaries transport a portion of the material derived from its catchment to the adjacent near shore region, such changes in sediment particles, organic matter, nutrients and metal input in almost all the studied estuaries and creeks of Maharashtra state should significantly affect the depositional environments of the near shore and offshore regions as well. It can therefore be strongly suggested that the biogeochemical processes in near shore and offshore regions of Maharashtra coast i.e. eastern Arabian Sea will also be widely affected.

FUTURE SCOPE

These studies were based on undated cores and age-dates needs to be investigated further for better understanding of time dependent changes in processes along the coast. In addition, earlier studies on terrestrialmarine influence in Rajapuri, Savitri and Amba estuaries were based on results of diatom studies, while that of Vaitarna estuary were based on stable carbon isotopic studies in addition to that of TOC/TN ratio. Similar studies should also be carried out on other estuaries and creeks present along west coast of India. The use of proxies should also be made uniform to get a precise knowledge and clear idea of recent changes in depositional environment along west coast of India. Such studies carried out all along the coast may help to establish whether the change as observed is controlled by global/ eustatic sea level rise or is controlled by local/regional factors resulting from reduction in precipitation, construction of dams, and diversion of fresh water.

Acknowledgement: We would also like to thank UGC and MoES for providing financial support to complete our research work. We would also like to thank Dr. Anant Pande for providing the details of the study locations.

References

- Aller R C., (1998). Mobile deltaic and continental shelf muds as suboxic, fluidized bed reactors. Marine Chemistry 61, 143-155.
- Aller R C, Hannides A, Heilbrun C. and Panzeca C. (2004). Coupling of early diagenetic processes and sedimentary dynamics in tropical shelf environments: the Gulf of Papua deltaic complex. Continental Shelf Research 24, 2455-2486.
- Battarbee R W. (1986). Diatom analysis In: Berglund B E (ed.) Handbook of Holocene Palaeoecology and Palaeohydrology. Wiley Chichester, 527-570.
- Berner R A. (1982). Burial of organic carbon and pyrite sulfur in the modern ocean: its geochemical and environmental significance. American Journal of Science, 282, 451-473.

- Bianchi T S. (2007). Biogeochemistry of estuaries. Oxford University Press.
- Blair N E, Leithold E L and Aller R C. (2004). From bedrock to burial: the evolution of particulate organic carbon across coupled watershed-continental margin systems. Marine Chemistry 92, 141-156.
- Blair N E, Leithold E L, Ford S T, Peeler K A, Holmes J C, Perkey D W. (2003). The persistence of memory: the fate of ancient sedimentary organic carbon in a modern sedimentary system, Geochimica et Cosmochimica Acta 67, 63-73.
- Canuel E A, Freeman K. H. andWakeham S G., (1997). Isotopic compositions of lipid biomarker compounds in estuarine plants and surface sediments. Limnology and Oceanography 42 (7), 1570-1583.

- Dessai D V G, Nayak G N. (2009). Distribution and speciation of selected metals in surface sediments, from the tropical Zuari estuary, central west coast of India. Environmental Monitoring and Assessment, 158, 117-137.
- Deswandikar A. (1993). The sea cliffs of rocky coast between Kelshi and Dabhol. In Coastal Geomorphology of Konkan (Karlekar S. ed). Aparna Publications, Pune, 235-236p.
- Fernandes L, and Nayak G N., (2012a). Geochemical assessment in a creek environment: Mumbai, west coast of India. Environmental Forensics, 13(1), 45– 54.
- Fernandes L, and Nayak G N., (2012b). Heavy metals contamination in mudflat and mangrove sediments (Mumbai, India). Chemistry and Ecology, 28(5), 435– 455.
- Fernandes L, Nayak G N, Ilangovan D, and Borole D V., (2011). Accumulation of sediment, organic matter and trace metals with space and time, in a creek along Mumbai coast, India. Estuarine, Coastal and Shelf Science, 91, 388–399.
- Folk R L., (1968). Petrology of Sedimentary rocks. Austin, Texas: Hemphills, pp.177.
- Gaudette H E, Flight W R, Toner L, and Folger D W., (1974). An inexpensive titration method for the determination of organic carbon in recent sediments. Journal of Sedimentary Petrology, 44, 249-253.
- Goni M A, Yunker M B, Macdonald R W, and Eglinton T I., (2005). The supply and preservation of ancient and modern components of organic carbon in the Canadian Beaufort Shelf of the Arctic Ocean. Marine Chemistry 93, 53-73.
- Gordon E S, and Goni M A., (2003). Sources and distribution of terrigenous organic matter delivered by the Atchafalaya River to sediments in the northern Gulf of Mexico. Geochimica et Cosmochimica Acta 67, 2359-2375.
- Harikumar, P. S., Nasir, U. P., and Mujeebu Rahman, M. P. (2009). Distribution of heavy metals in the core sediments of a tropical wetland system. International Journal of Environment Science and Technology, 6 (2), 225-232.
- Hedges J., (1992). Global biogeochemical cycles: progress and problems. Marine Chemistry 39, 67-93.
- Hedges J I, and Keil R G., (1995). Sedimentary organic matter preservation: an assessment and speculative synthesis. Marine Chemistry 49, 81-115.
- Karbassi, A.R., and Shankar, R. (2005). Geochemistry of two sediment cores from the west coast of India. International Journal of Environmental Science & Technology, 1(4), 307-316.
- Karlekar S., (1993). The tidal landforms of Uran-Alibag-Murud coast. In Coastal Geomorphology of Konkan (Karlekar S. ed). Aparna Publications, Pune, 65p.
- Kumar S. P. and Edward J K P., (2009). Assessment of metal concentration in the sediment cores of

Manakudy estuary, south west coast of India. Indian Journal of Marine Science, 38(2), 235–248.

- Mate I., (1993). The sea caves of Guhagar coast. In Coastal Geomorphology of Konkan (Karlekar S. ed). Aparna Publications, Pune, 259p.
- Nair M N M, and Ramchandran K K., (2002). Textural and trace elemental distribution in sediments of Beypore Estuary (S-W Coast of India) and adjoining inner shelf. Indian Journal of Marine Sciences, 31, 295-304.
- Nair M P, and Sujatha C H., (2012). Biogeochemical quality assessment of the sediments in Kerala coast. International Journal of Environmental Sciences, 3 (1), 707-719.
- Naskar K, and Mandal R., (1999). Ecology and biodiversity of Indian Mangroves. Part I: Global status. Vol (1), 150-155, Published by: Daya Publishing House. ISBN 81-7035-191-X.
- Nayak G N., (2005). Indian Ocean Coasts, Coastal Geomorphology. In Encyclopedia of Coastal Science (Schwartz ed). Springer press, 555p.
- Pande A., (2014). Depositional environments and processes within mudflats and mangroves along central west coast of India. Ph.D Thesis, Goa University, India.
- Pande A, and Nayak G N., (2013a). Depositional environment and preferential site of metal concentration in mudflats of dharamtar creek, west coast of India. Indian Journal of Geo-Marine Sciences 42(3), 360–369.
- Pande A, and Nayak G N., (2013b). Understanding distribution and abundance of metals with space and time in estuarine mudflat sedimentary environment. Environ Earth Sci. doi:10.1007/s12665-013-2298-y
- Pande A, Nayak G N, Prasad V, Prakash Babu C., (2014). Geochemical and Diatom records of recent changes in depositional environment of a Tropical creek, Central west coast of India, Environmental Earth Sciences (DOI 10.1007/s12665-014-3799-z).
- Ram A, Rokade M A, Borole D V, and Zingde M D., (2003). Mercury in sediments of Ulhas estuary. Marine Pollution Bulletin, 46, 846–857.
- Sano T, Fujii T, Deshmukh S S, Fukuoka T, and Aramaki S., (2001). Differentiation processes of Deccan Trap Basalts: Contribution from geochemistry and experimental petrology. Journal of Petrology, 42 (12), 2175-2195.
- Sen G., (2001). Generation of Deccan Trap magmas. P Indian AS-Earth, 110 (4), 409-431.
- Shankar M N R, and Mohan G. (2006). Assessment of the groundwater potential and quality in Bhatsa and Kalu river basins of Thane district, western Deccan volcanic province of India. Environmental Geology, 49, 990-998.
- Singh K T, and Nayak G N., (2009). Sedimentary and geochemical signatures of depositional

environment of sediments in mudflats from a microtidal Kalinadi estuary, Central west coast of India. Journal of Coastal Research, 25 (3), 641–650.

- Singh K T, Nayak G N, Fernandes L L, Borole D V, and Basavaiah N., (2013). Changing environmental conditions in recent past—Reading through the study of geochemical characteristics, magnetic parameters and sedimentation rate of mudflats, central west coast of India. Palaeogeography Palaeoclimatology Palaeoecology. <u>http://dx.doi</u>.org/ 10.1016/j.palaeo.2013.04.008
- Siraswar R, and Nayak G N., (2011). Mudflats in lower middle estuary for concentration of metals. Indian Journal of Marine Science, 40(3), 372–385.
- Stein R, and Macdonald R W., (2004). The Organic Carbon Cycle in the Arctic Ocean. Springer, 363 pp.
- Volvoikar, S. P., and Nayak, G. N. (2013a). Depositional environment and geochemical response of mangrove sediments from creeks of northern Maharashtra coast, India. Marine Pollution Bulletin, 69:223–227.

- Volvoikar S P, and Nayak G N., (2013b). Evaluation of impact of industrial effluents on intertidal sediments of a creek. International Journal of Environmental Science and Technology, 10, 941–954.
- Volvoikar S P, and Nayak G N., (2014). Factors controlling the distribution of metals in intertidal mudflat sediments of Vaitarna estuary, North Maharashtra coast, India. Arabian Journal of Geoscience, DOI 10.1007/s12517-013-1162-4
- Volvoikar S P, and Nayak G N., (2015). Impact of industrial effluents on geochemical association of metals within intertidal sediments of a creek. Marine Pollution Bulletin, 99 (1), 94-103.
- Volvoikar S P, Nayak G N, Mazumdar A, and Peketi A., (2014). Reconstruction of depositional environment of a tropical estuary and response of ä¹³C_{org} and TOC/TN signatures to changing environmental conditions. Estuarine Coastal Shelf Science, 139, 137-147.
- Wensink H., (1973). Newer paleomagnetic results of the Deccan Traps, India. Tectonophysics, 17, 41-59.